FRIENDS/PARTNERS IN AVIATION WEATHER

PROGRESS IN TURBULENCE INFORMATION

Dan Stack, Debbie Roland - Leaders

Air Turbulence Potential

MODERATE TO SEVERE

THIS PRODUCT SHOULD NOT REPLACE A FLIGHT BRIEFING

As of 3:43 am

ET



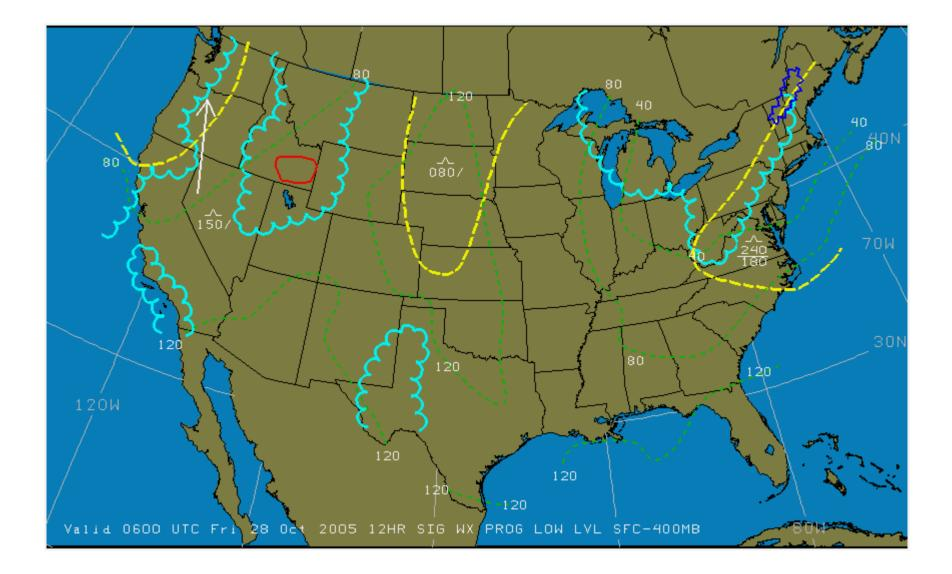
*Moderate to Severe Turbulence and/or Sustained Surface Winds of 30 Knots (35 MPH) or Higher Possible.

The Weather Channel

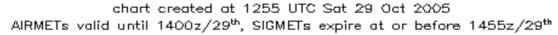
weather.com

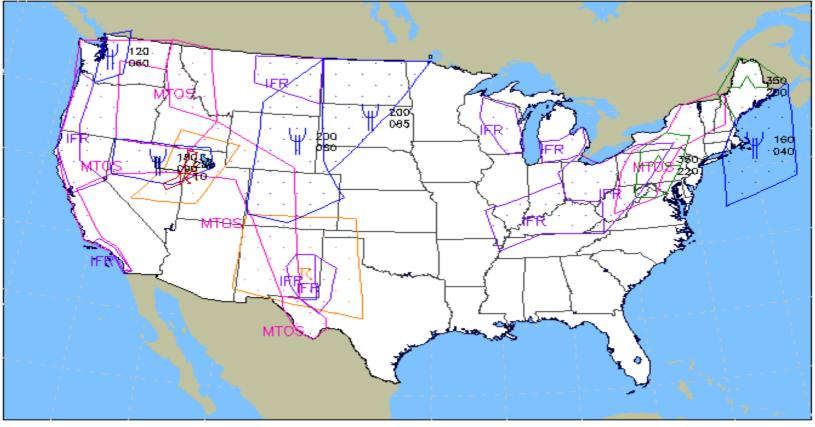
Valid for 6 Hours

28 Oct 2005 07:44 GMT / 28 Oct 2005 03:44 AM EDT



All active AIRMETs and SIGMETs









IFR Instrument Flight Rules AIRMET MTOS

Mountain Obscuration AIRMET ⊂. Convective

Outlook

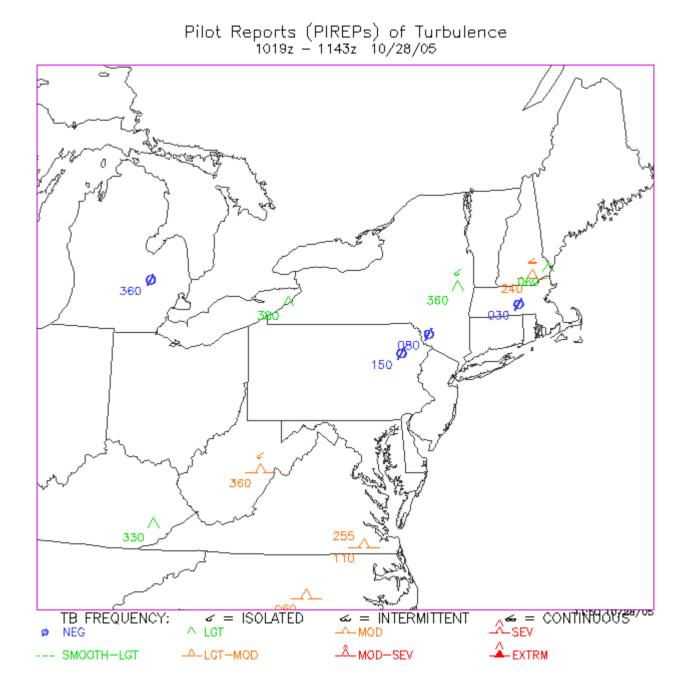
R

Convective SIGMET

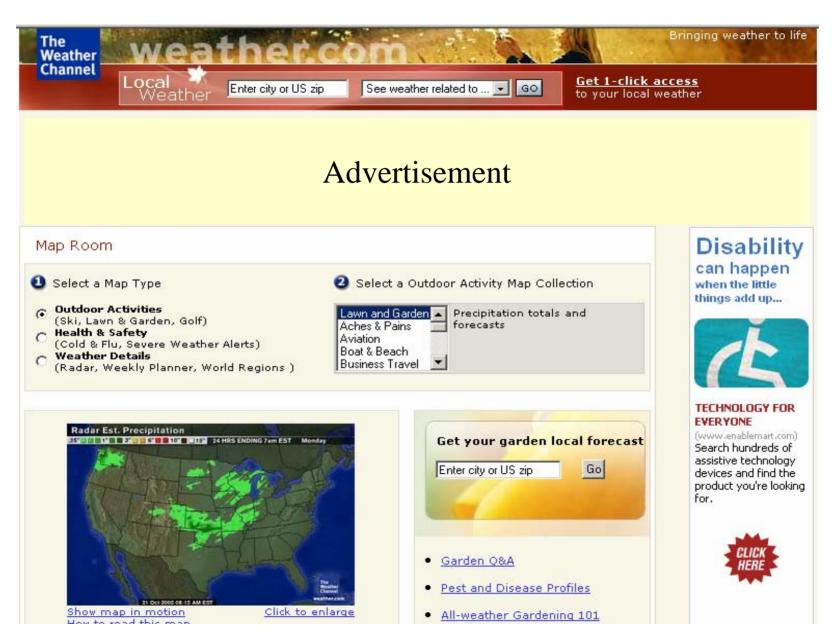
Turbulence AIRMETs (green) and SIGMETs (red)

chart created at 1055 UTC Fri 28 Oct 2005 AIRMETs valid until 1400z/28th, SIGMETs expire at or before 1255z/28th





Put your title here



ADDS - AIRMETs form resultsAviation Digital Data Service (ADDS) Output produced by AIR/SIGMET form found at http://adds.aviationweather.noaa.gov/airmets/index.php

WAUS41 KKCI 290745 BOST WA 290745 AIRMET TANGO UPDT 1 FOR TURB VALID UNTIL 291400 AIRMET TURB...ME NH FROM 70NW PQI TO 20NNE PQI TO YSJ TO ENE TO YSC TO 70NW PQI OCNL MOD TURB BTN FL200 AND FL350. CONDS ENDG 12-14Z.

WAUS41 KKCI 290745 BOST WA 290745 AIRMET TANGO UPDT 1 FOR TURB VALID UNTIL 291400 AIRMET TURB...NY PA WV VA MD DC FROM SYR TO 30W ALB TO ETX TO DCA TO CSN TO 30E EKN TO 30E JHW TO SYR OCNL MOD TURB BTN FL220 AND FL350. CONDS DVLPG THRU 14Z..SHFTG SSEWD THRU 20Z.